


GEOLOGICAL INFORMATION AND MODELING

# GEOLOGICAL INFORMATION AND MODELING

**Thematic Core Service** 

















## **Overview**

 A comprehensive understanding of the Earth's composition and its geological processes is needed to ensure the sustainability of georesources and of the environment.

• The ever-evolving field of geology is one of the main pillars to fully comprehend the mechanisms and dynamics of the solid Earth.






# **Geological Information and Modeling TCS**

The Geological Information And Modeling (GIM) Thematic Core Service (TCS):

- develops and consolidates information and data infrastructures produced by the geological international community;
- provides virtual access to geological data, maps, and models;
- allows users to retrieve consolidated information produced by research facilities, and share and publish their data and content on the EPOS' ICS platform.





## **Services**

## **2 Community Portals**


- One Geology
- EGDI (European Geological Data Infrastructure)

## 8 DDSS (Data, Data Products, Software and Services)

divided into 4 categories

- Boreholes
- Geological Maps
- Mineral Resources Occurrences
- 3D Model Metadata






# **Geological Information and Modeling TCS**

- Present-day societal challenges revolve around the monitoring of geohazards and the management of georesources.
- An **integrated research infrastructure** is crucial to help societies address those challenges and secure a sustainable future for the planet.
- Inside the EPOS infrastructure, members of the geological community will be able to complement their geological data with all solid Earth data and knowledge accessible in EPOS.

















## Contacts

## **EPOS TCS Geological Information and Modeling mini-website**

https://www.epos-eu.org/tcs/geological-information-and-modeling

#### **EPOS** website

https://www.epos-eu.org/

#### **Email address**

info@epos-eu.org



